

Florida Marine Debris Emergency Response Guide: Field Reference Guide

NOAA Marine Debris Program National Oceanic and Atmospheric Administration U.S. Department of Commerce December 2023

Table of Contents

1 Introduction	2
1.1 Purpose	2
1.1 Purpose	2
2 Florida Marine Debris Response Flowchart	
3 Organization Jurisdictions and Capabilities	5
3.1 Florida Marine Debris Response Maps	5
3.2 Response Capabilities	10
4 Permitting and Compliance Requirements in Florida	13
5 Contact Information	15

1 Introduction

1.1 Purpose

This Field Reference Guide condenses information contained in the Florida Marine Debris Emergency Response Guide: Comprehensive Guidance Document (Guide) to facilitate use during emergency response operations. While the Comprehensive Guidance Document serves as a complete reference for marine debris response in Florida, the Field Reference Guide includes organization contacts and the most pertinent information for quick reference in the field and during times of crisis. Both documents and subsequent versions will be posted on the NOAA Marine Debris Program website at https://marinedebris.noaa.gov/our-work/emergency-response.

The purpose of these documents is to improve preparedness for response and recovery operations following a disaster that generates marine debris in Florida. The *Comprehensive Guidance Document* and complementary *Field Reference Guide* outline existing response structures at the local, state, and federal levels to facilitate a coordinated, well-managed, and immediate response to marine debris incidents impacting the state of Florida. Individual organization roles and responsibilities are presented in a consolidated one-page <u>flowchart</u> which functions as a decision tree for marine debris response. Organization jurisdictions are presented in state <u>maps</u>, with a dynamic version available <u>online</u>. Additionally, permitting and compliance requirements for marine debris removal have been synthesized in a one-page reference <u>handout</u>.

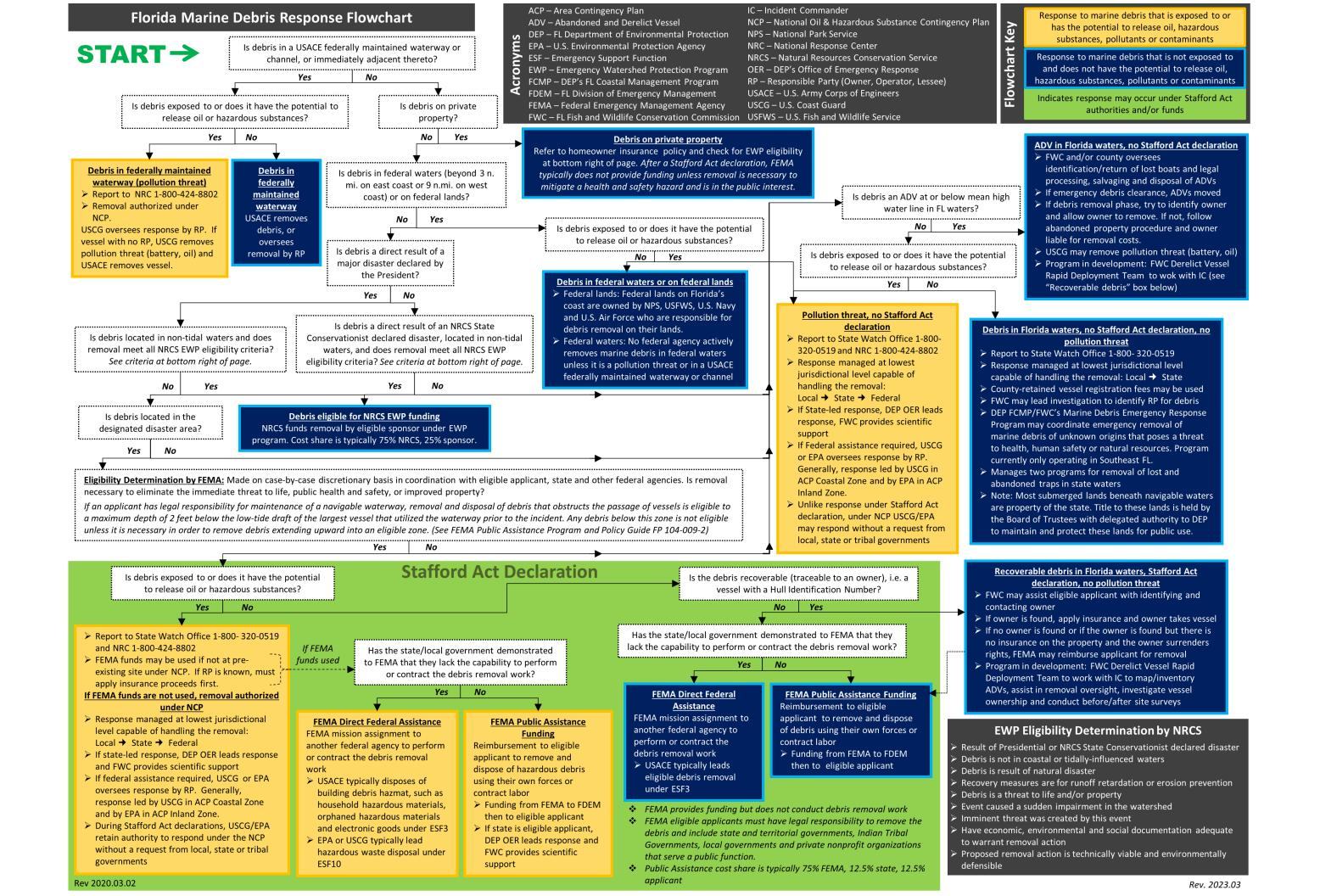
1.2 Scope of Guide

The *Guide* addresses both natural and anthropogenic marine debris incidents affecting Florida's coastline. In 33 U.S.C. § 1956(3), marine debris is defined as any persistent solid material that is manufactured or processed and directly or indirectly, intentionally or unintentionally, disposed of or abandoned into the marine environment or Great Lakes. Although vegetative debris is not included in the legal definition for marine debris, Florida stakeholders have identified it as a common debris stream of concern following natural disasters. Therefore, in this document, the term marine debris is used more generally and also includes vegetative material and debris that

could be exposed to or release oil, hazardous substances, pollutants, or contaminants that enters a waterway following an acute incident and poses a threat to the natural or built environment. This also includes shoreline and wetland debris and debris in some inland, non-tidal waterways.

2 Florida Marine Debris Response Flowchart

The "Florida Marine Debris Response Flowchart" on the following page provides a visual one-page representation of agency roles and responsibilities. The flowchart functions as a decision tree for marine debris response with color-coded endpoints. Yellow endpoints represent response to marine debris that is exposed to or has the potential to release oil, hazardous substances, pollutants, or contaminants. Blue endpoints represent response to marine debris that is not exposed to and does not have the potential to release oil, hazardous substances, pollutants, or contaminants. Endpoints within the green shaded area indicate that response may occur under Robert T. Stafford Disaster Relief and Emergency Assistance Act (Stafford Act) authorities and/or funding.

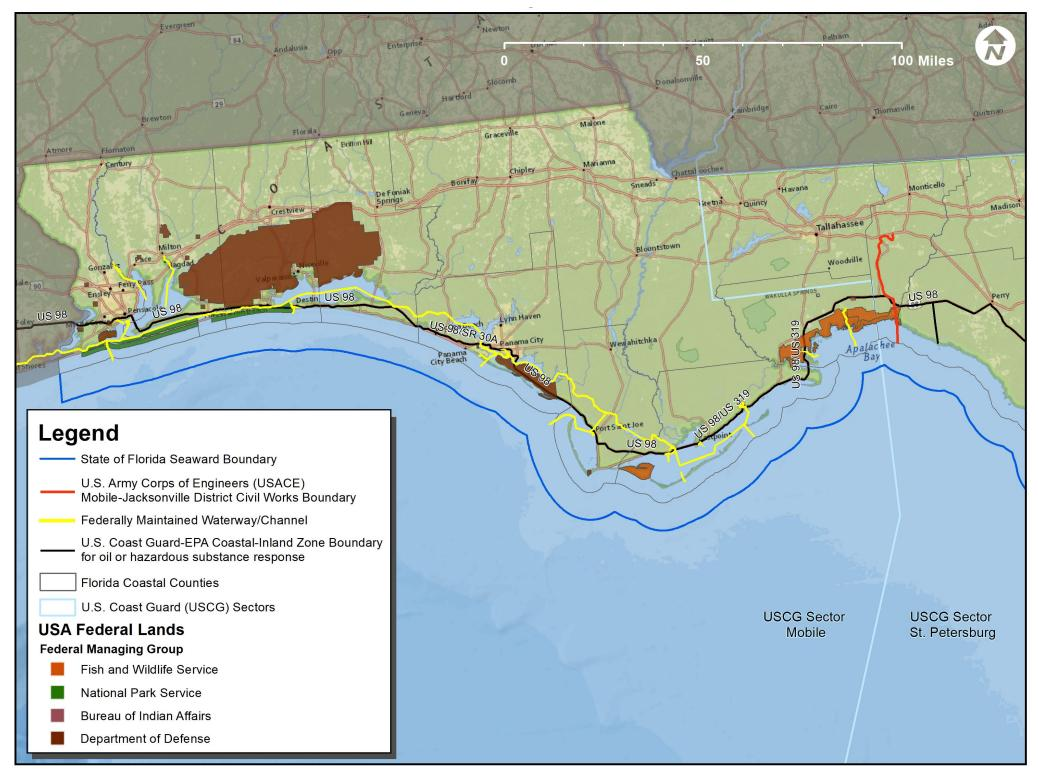


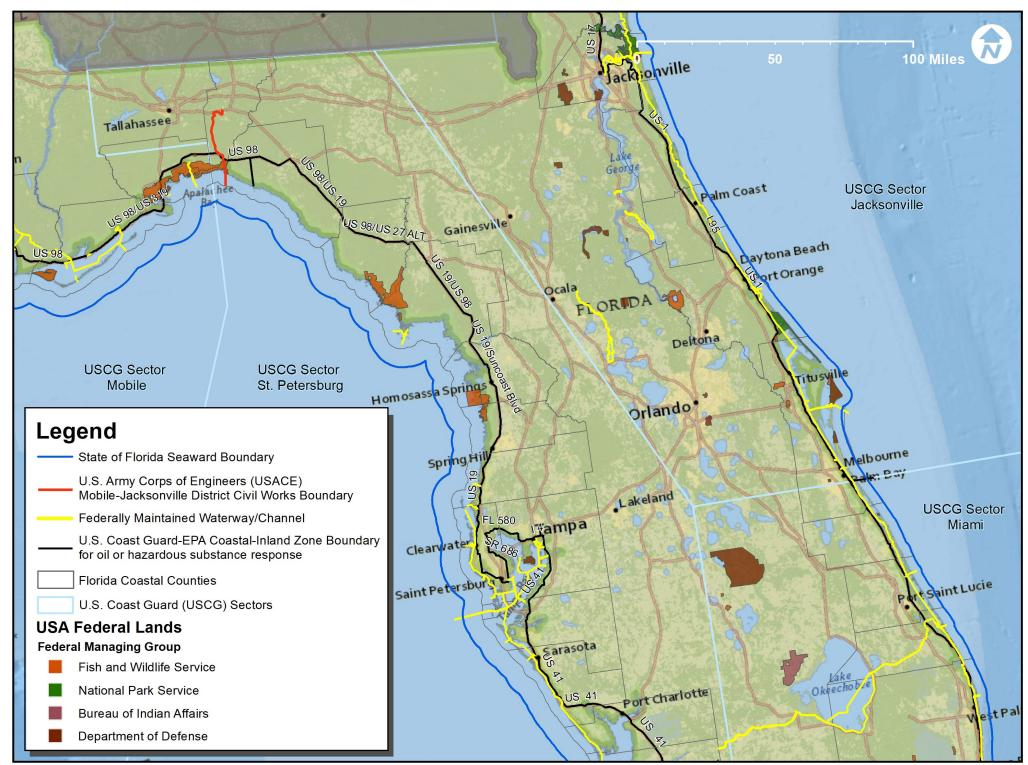
3 Organization Jurisdictions and Capabilities

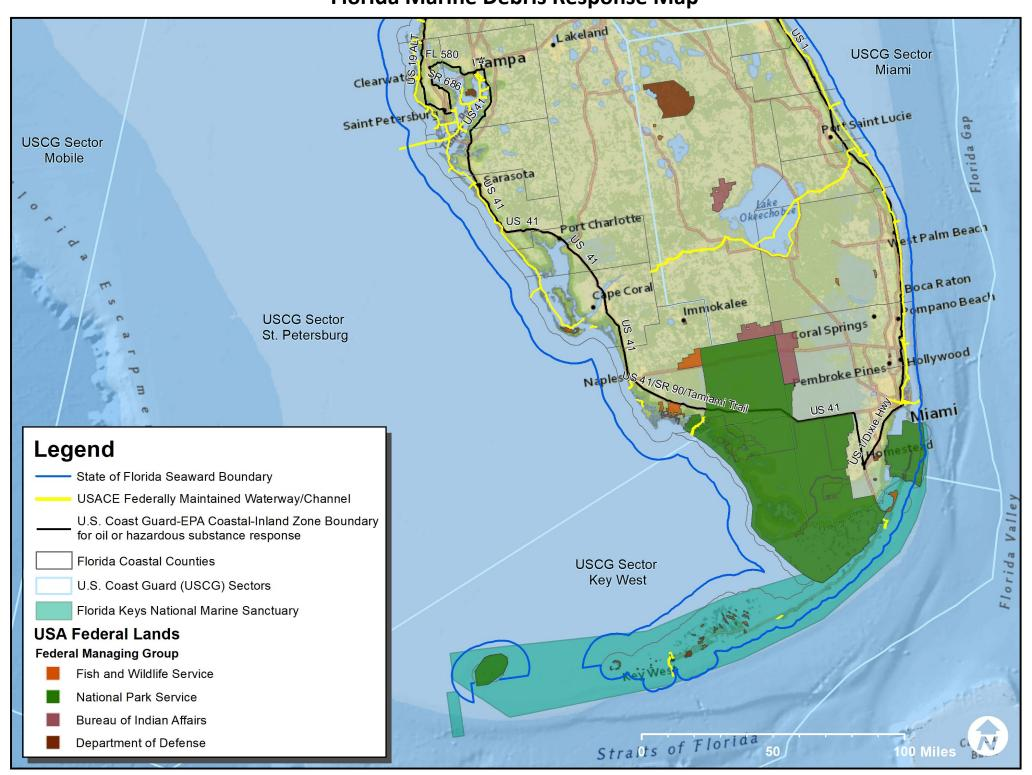
3.1 Florida Marine Debris Response Maps

The "Florida Marine Debris Response Map" displays relevant agency jurisdiction boundaries. After a marine debris incident, the agency (or agencies) with jurisdiction and authority for removing debris will vary depending on where the debris is located. These regional maps include information that stakeholders identified as important in determining jurisdiction within the state. A dynamic version of the response map is also available <u>online</u> in the Environmental Response Management Application (ERMA).









3.2 Response Capabilities

	Yes - In-house Capability	252	ED 51.45	5146	BSEE ¹²	FEMA		NDCC		A 05	11500	U.S. EPA	LICELAG
	Contract (Cont) - Contracted Capability	DEP	FDEM ⁵	FWC	B2FF	Region IV ¹³	NOAA	NRCS	US	ACE	USCG	Region IV ³⁰	USFWS
A5	IT support during response (server/storage space for data and information sharing)	Yes ^{1,2}	-	Yes ⁷	-	-	-	ı	Cont ¹⁷	Yes ¹⁸	-	Yes	-
Technology	Multi-beam sonar	-	-	Contract ⁷	-	1	Yes	1	Yes ¹⁷	Cont ¹⁸	-	Contract	-
chn	Side scan sonar	-	-	Yes ^{7,8}	-	-	Yes	-	Yes ¹⁷	Cont ¹⁸	-	Contract	-
Ţ	Single-beam sonar	-	-	Yes ^{7,8}	-	-	Yes	-	Yes ¹⁷	Cont ¹⁸	-	Contract	-
	Remote sensing capabilities	-	-	Yes ^{7,9}	-	-	Yes	-	Yes ¹⁷	Cont ¹⁸	-	Contract	-
	Communication/public information expertise (dedicated spokesperson/Public Information Officer)	Yes ²	Yes	Yes ^{7,8}	-	-	Yes ¹⁴	-	Y	es	-	Yes	-
	Compliance and permitting expertise	Yes ^{2,3}	Yes	Yes ⁸	-	Yes	Yes	Yes	Y	es	-	Yes	Yes
	Data/information management capabilities	Yes ²	Yes	Yes ^{7,8}	-	-	Yes ¹⁴	1	Ye	S ¹⁸	-	Yes	-
	Debris modeling expertise (transport, hindcasting, etc.)	-	-	Yes ⁸	-	-	Yes	-	Ye	s ¹⁸	-	Contract	-
Expertise	Dedicated waterway/marine debris staff (responders, response team, regional coordination, etc.)	-	Yes ⁶	-	-	-	Yes	-	Ye	s ¹⁸	Yes	Yes	-
EX.	Dive support	Yes ² Cont ³	-	Yes ⁸	-	-	Yes	1	Cont	ract ¹⁷	Yes ²²	Contract	-
Norkforce	Environmental expertise (location of sensitive areas, endangered species present, etc.)	Yes ^{2,3}	Yes	Yes ^{7,8}	Yes	Yes	Yes ^{14,15}	Yes		es	Yes	Yes	Yes
Vorl	GIS mapping and plotting of imagery	Yes ²	Yes	Yes ^{7,8}	-	Yes	Yes	1	Yes ¹⁹		-	Yes	-
>	Hazardous substance and/or oiled debris expertise	Yes ^{2,3}	-	Yes ⁷	-	-	Yes	1	Ye	S ¹⁸	Yes	Yes	-
	Incident Command System (ICS) trained staff	Yes ^{2,3}	Yes	Yes ^{7,8}	-	Yes	Yes	-	Y	es	Yes	Yes	-
	Technical expertise for removal operations (techniques, best management practices, etc.)	Yes³	-	-	-	Yes	Yes	Yes	Cont ¹⁷	Yes ^{18,20}	Yes	Yes	-
	Volunteer manpower	Yes ²	Yes	Yes ⁸	-	ı	Yes ¹⁴	1		-	-	Yes	Yes
	Waterway management authority (law enforcement officers)	-	-	Yes ⁸	-	-	Contract ¹⁴	-		-	Yes	-	-
	Aircraft	-	-	Yes ¹⁰	-	-	Yes	-		_	Yes	Contract	-
	Barge, Self-loading barge	-	-	-	-	-	-	-	Yes ¹⁷	Cont ¹⁸	-	Contract	-
	Boom	Contract ³	-	-	-	-	-	-	Yes ¹⁷	Cont ¹⁸	Contract ²³	Contract	-
	Crane, Knuckleboom crane	-	-	-	-	-	-	-	Yes ¹⁷	Cont ¹⁸	-	Contract	-
텉	Environmental clamshell dredge	-	-	-	-	-	-	-	Con	tract	-	Contract	-
me	Excavator	Contract ³	-	-	-	-	-	-	Yes ¹⁷	Cont ¹⁸	-	Contract	-
Equipment	Remotely Operated Vehicle (ROV)		-	-	-	-	-	-	Y	es	-	Contract	-
ы	Sampling equipment	Yes ^{2,3}	-	Yes ^{7,8}	-	-	-	-	Cont	ract ¹⁸	-	Yes	-
	Unmanned Aerial Vehicle (UAV)/Surveillance drones	-	-	-	-	-	Yes	-	Y	es	Yes ²⁴	Contract	-
	Vessels	Yes ² Cont ³	-	Yes ^{7,8}	-	-	Yes	1	Yes ¹⁷	Cont ¹⁸	Yes	Contract	Yes
	Other specialized equipment that cannot be readily procured immediately following a debris incident	-	-	Yes ^{7,11}	-	-	Yes ¹⁴	-	Cont	ract ¹⁸	Yes	Contract	Yes

	Yes - In-house Capability Contract (Cont) - Contracted Capability	DEP	FDEM⁵	FWC	BSEE ¹²	FEMA Region IV ¹³	NOAA	NRCS	USAG	CE	USCG	U.S. EPA Region IV ³⁰	USFWS
	Contracting: Contract authority and oversight capabilities	Yes³	Yes	Yes ⁷	-	ı	Yes	ı	Cont ¹⁷	Yes ¹⁸	Yes ²⁵	Yes	-
	Contracting: Pre-approved removal contractors	Yes ³	-	-	-	1	1	1	Yes ¹	18	Yes ²⁶	Yes	-
	Contracting: Pre-event contracts and staged agreements in place	-	-	-	-	-	-	-	Yes ¹	18	Yes ²⁶	-	-
	Docks for wet storage of vessels	Yes ²	-	Yes ^{7,10}	-	-	Yes ¹⁴	-	-		Yes ²⁷	-	-
	Facility suitable for establishing an emergency operations center (EOC)	Yes²	Yes	Yes ⁷	-	-	Yes	-	Yes	5	Yes	Contract	-
	Funding for marine debris removal	Yes³	-	Yes ¹⁰	-	-	Yes ¹⁶	Yes	Yes ²	21	Yes ²⁸	Yes	-
S	Laboratory space	Yes ^{2,3}	-	Yes ⁷	-	-	-	-	Contra	act ¹⁸	-	Yes	-
Logistie	Pre-designated landfill/disposal sites	Contract ¹	-	-	-	-	-	-	-		-	-	-
Log	Research program established to analyze long-term trends, impacts, etc.	Yes ²	Yes	Yes ⁷	-	-	Yes	-	Yes ¹	18	-	-	-
	Staging/Off-Loading: Land with water access to stage, offload debris (has not been evaluated for suitability or officially pre-designated)	Yes ²	-	Yes ¹⁰	-	ı	Yes ¹⁴	-	-		-	-	-
	Staging/Off-Loading: Pre-designated staging, off- loading and special handling areas (already evaluated for suitability)	Yes ^{2,4}	-	Yes ¹⁰	-	ı	ı	ı	-		Yes	-	-
	Staging area for dry storage of vessels	Yes ²	-	Yes ¹⁰	-	-	Yes	-	Yes ¹	18	Yes ²⁹	-	Yes
	Other logistical support, including fuel, housing, food, etc.	Yes ²	Yes	-	-	-	-	-	-		-	Yes	-

Note: Each agency self-reported capabilities which could be used during marine debris response in Florida. Agencies were asked to indicate whether capabilities were in-house or were contracted through a third party. Footnotes refer to additional information provided for a particular capability. While not included in this table, local jurisdictions may also possess capabilities listed above and should be included in all phases of response to maximize utilization of local expertise and resources.

¹ DEP	Solid Waste Section
² DEP	Apalachicola National Estuarine Research Reserve
3DEP	Office of Emergency Response (OER). Contracting authority for OER response/cleanup contracts only.
⁴ DEP	Solid Waste Section assists counties with identifying debris storage areas and pre-approves debris staging areas annually
5FDEM	ESF lead contacts from other agencies may provide capabilities listed
⁶ FDEM	Debris staff may not always deploy to local events
⁷ FWC	Fish and Wildlife Research Institute (FWRI). Response would have to be of enough magnitude to warrant that FWRI move
	resources.

8FWC Division of Habitat and Species Conservation 9FWC Refers to post-processing of remote sensing ¹⁰FWC Division of Law Enforcement ¹¹FWC Refers to mobile response trailer with satellite communications and Wi-Fi ¹²BSEE BSEE may have other capabilities, but agency mission does not directly support debris response ¹³FEMA Capabilities contingent upon a Presidential major disaster declaration. FEMA capable of mission-assigning other federal support to increase capabilities. FEMA has interactive live collection and mapping capabilities and a template wet debris collector map for Region IV. Capability is particular to Florida Keys National Marine Sanctuary (FKNMS) ¹⁴NOAA ¹⁵NOAA Coordinates marine mammal and sea turtle stranding response and reviews proposed debris removal activities for compliance with ESA and Magnuson-Stevens Fisheries Conservation and Management Act Funding through grant program and possible Congressional supplemental funding ¹⁶NOAA 17USACE **Jacksonville District** ¹⁸USACE Mobile District ¹⁹USACE Have GIS cadre for response ²⁰USACE Have planning response teams ²¹USACE Funding in place for federal projects only ²²USCG Not typically used for marine debris ²³USCG Small amounts of boom on hand but capable of using pre-event contracts for larger pollution events ²⁴USCG Not typically used for marine debris ²⁵USCG **USCG** contracts only ²⁶USCG For pollution incidents only ²⁷USCG Limited space and suitable for larger vessels only Funding for pollution incidents only ²⁸USCG ²⁹USCG Limited space 30**EPA** EPA routinely conducts removal operations of hazardous substances and oil, including debris. EPA resources would be tasked by the EPA personnel operating in the Unified Command or by EPA's Federal On-Scene Coordinator/Duty Officer in Region 4.

4 Permitting and Compliance Requirements in Florida

The "Permitting and Compliance for Marine Debris Removal in Florida" handout on the following page synthesizes permitting and compliance requirements that must be met before marine debris removal operations begin. The top portion of the handout outlines the process to follow to stay in compliance, while the bottom portion highlights specific state and federal agency requirements with general contact information.

Permitting and Compliance for Marine Debris Removal in Florida

- FL Department of Environmental Protection (DEP) permit may be required if debris removal involves alteration of surface water flows or is on or likely to affect natural sandy beaches. A separate state-owned submerged lands authorization may be needed if work is along navigable waters and extends past the mean high water line.
- U.S. Army Corps of Engineers (USACE) permit may be required for debris removal in waterways and wetlands if the activity involves dredging, the discharge of dredge or fill material, or involves structures or work impacting the navigability of a waterway. USACE, DEP and Water Management Districts (WMD) have a joint application process.
- The lead federal agency is responsible for compliance with National Environmental Policy Act (NEPA), federal coastal consistency and consulting with tribal and resource agencies including Florida Bureau of Historic Preservation, U.S. Fish and Wildlife Service (USFWS) and the National Oceanic and Atmospheric Administration (NOAA) as required.

Compliance process when permit is required

Federally Funded Response

(for example, FEMA funding under Stafford Act declaration)

Federal Agency Coordination

Coordinate with federal funding agency regarding environmental compliance requirements before applying for DEP/WMD-USACE permit

State/Local Response

(No federal funding)

Permit Application

application to DEP or WMD who stribute application to USACE. Both

Permit Issued

Review all permit conditions including DEP or WMD and resource agency equirements. Generally, USACE will not issue a permit until DEP or WMD issues the required state authorization

Debris Removal Begins

All permit conditions and DEP or WMD and resource agency requirements must be followed during debris removal activities

- Lead federal agency is responsible for NEPA compliance, federal coastal consistency, and consultations with Florida Bureau of Historic Preservation, USFWS and NOAA as required.
- FEMA is the lead federal agency under Stafford Act declaration. Florida Division of Emergency Management (FDEM) Debris & Special Considerations Program maintains close consultation with FEMA to ensure compliance by applicants is maintained.
- Debris removal under Stafford Act declaration may trigger emergency permitting process.

As the lead federal agency, USACE will ensure NEPA compliance, federal consistency with Florida's Coastal Management Program, and consult with Florida Bureau of Historic Preservation, USFWS and NOAA as required.

About NEPA

The National Environmental Policy Act (NEPA) requires federal agencies to follow a specific planning process to ensure environmental consequences of a federally funded actions are considered.

Agency Requirements and Contact Numbers

Florida Department of **Environmental Protection (DEP)**

Submerged Lands and **Environmental** Resource Coordination 850-245-8702

Beaches, Inlets and **Ports Program** 850-245-8020

- DEP district offices, Water Management Districts (WMD) or delegated local governments serve as the initial agency to submit a permit application. DEP/WMD/local government distributes a copy to USACE and both agencies independently process application.
 - Environmental Resource Program (ERP) permit required if debris removal alters surface water flows, such as dredging or filling
 - State-owned submerged lands authorization required if debris removal is along navigable waters past mean high water line
- Joint Coastal Permit required if debris removal is on or likely to affect Florida's natural sandy beaches
- Permit not required to remove derelict vessel from state waters if best management practices are followed and environment in unharmed
- U.S. Army Corps of **Engineers (USACE)**

Jacksonville District Regulatory Division 904-232-1177

- Permit(s) that may be required for removal work in waterways and wetlands
 - NWP-3 Maintenance for removal/maintenance of culverts, sediments or debris accumulated around outfalls, bridges, etc. in wetland areas
 - NWP-22 Removal of Vessels for removal of wrecked, abandoned, or disabled vessels or other man-made obstructions to navigation
 - NWP-37 Emergency Watershed Protection & Rehabilitation for work done under NRCS's Emergency Watershed Protection program
 - NWP-38 Cleanup Hazardous/Toxic Waste for containment, stabilization, or removal of hazardous or toxic waste not under CERCLA/NCP

Florida Department of State

Bureau of Historic Preservation 850-245-6333

- Serves as the State Historic Preservation Office (SHPO) and ensures compliance with the National Historic Preservation Act.
- Consultation with State Historic Preservation Office required if marine debris response involves federal permits and/or funding (USACE permit, FEMA funding, etc.) and has the potential to affect historic or cultural sites included in or eligible for the National Register of Historic Places.

U.S. Fish and Wildlife Service (USFWS)

Panama City ESO 850-769-0552 North Florida ESO 904-731-3336 **South Florida ESO** 772-562-3909

- debris response involves Federal permits and/or funding (USACE permit, FEMA funding, etc.) to comply with:
- Endangered Species Act (ESA) to ensure actions do not adversely affect listed threatened or endangered species or critical habitat for land and freshwater species and certain marine species such as manatee.
- Coastal Barrier Resources Act to ensure actions do not encourage development on coastal barriers along the Gulf and Atlantic coasts.

Consultation with local Ecological Services Office (ESO) required if marine

National Oceanic and Atmospheric Administration (NOAA)

lational Marine Fisheries Service (NMFS) ESA: 727-824-5312 EFH: 727-551-5736

Florida Keys National 305-797-7229

- Marine Sanctuary (FKNMS)
- Florida Division of **Emergency** Management (FDEM) Bureau of Recovery, **Debris & Special Considerations Program** 850-922-5914

- NMFS: Consultation required if marine debris response involves federal permits and/or funding (USACE permit, FEMA funding, etc.) to comply with:
 - Endangered Species Act (ESA) to ensure actions do not adversely affect listed threatened or endangered marine species or critical habitat.
 - Magnuson-Stevens Fisheries Conservation and Management Act to ensure actions do not adversely affect Essential Fish Habitat (EFH).
- FKNMS: Consultation required for federal actions internal or external to a national marine sanctuary, including private activities authorized by licenses, leases, or permits, that are likely to destroy, cause the loss of, or injure any sanctuary resources.
- FKNMS: General Permit or Letter of Authorization required for debris removal projects involving activities that are prohibited by FKNMS regulation or are likely to destroy, cause the loss of, or injure any sanctuary resource.
- Maintain office in the Joint Field Office with FEMA's Environmental and Historic Preservation (EHP) section during Stafford Act declarations
- Assist both Public Assistance and Individual Assistance program with environmental and historic preservation compliance and maintain coordination with FEMA throughout the process of recovery.

Rev. 2023.03

Contact Information

Note: Contact information is only included for organizations who have provided and/or approved information in the following tables.

State/Local Agencies

Agency	Division	Торіс	Point of Contact	Phone	Email
County Emergency Management Agencies	-	-	See FDEM, 2020a at https://www.floridadisaster.org/counties/	-	-
Florida Department	Division of Animal Industry	ESF 17 Animal and Agricultural Issues	LeiAnna Tucker	850-410-0920	Leianna.Tucker@FDACS.gov
of Agriculture and Consumer Services	Division of Animal moustry	ESF 17 Animal and Agricultural issues	Benjamin Motes	850-321-9830	Benjamin.Motes@FDACS.gov
(FDACS)	Division of Aquaculture	Coordination	Portia Sapp	850-617-7600	Portia.Sapp@FDACS.gov
	Division of State Lands: Bureau of Public Land Administration	Planning and coordination	Brad Richardson	850-245-2563	Brad.Richardson@FloridaDEP.gov
	Division of State Lands: Submerged Lands Section	Determines state ownership of submerged coastal areas	Title and Land Records Section	850-245-2555	-
	Division of Waste Management: Solid Waste Section	Debris management and disposal	El Kromhout, Environmental Administrator	850-245-8744	Elizabeth.Kromhout@FloridaDEP.gov
	Division of Water Resource Management: Beaches, Inlets and Ports Program	Joint Coastal Permit	See DEP, 2020a at https://floridadep.gov/rcp/beaches-inlets- ports	850-245-8020	BIPP@FloridaDEP.gov
Florida Department of Environmental	Division of Water Resource Management: SLERC	ERP permit	See DEP, 2020c for District Offices at https://floridadep.gov/districts	850-245-8702	-
Protection (DEP)	Office of Resilience and	Capability contact for equipment	Jason Garwood, Research Coordinator	850-670-7716	Jason.Garwood@FloridaDEP.gov
	Coastal Protection:	Capability contact for IT support	Jennifer Harper, Manager	850-670-7716	Jennifer.Harper@FloridaDEP.gov
	Apalachicola NERR	Capability contact for IT support	Megan Lamb, Stewardship Coordinator	850-670-7709	Megan.Lamb@FloridaDEP.gov
	Office of Resilience and	Southeast Florida Marine Debris	Taylor Tucker, Reef Resilience Coordinator	561-681-6631	Taylor.Tucker@FloridaDEP.gov
	Coastal Protection: Coral Reef Conservation Program	Reporting and Removal Program	SEAFAN Hotline	866-770-SEFL (7335)	Coral@FloridaDEP.gov
	Office of Resilience and Coastal Protection: FCMP	Marine debris rapid response coordination	Ann Lazar, Environmental Administrator	850-245-2168	Ann.Lazar@FloridaDEP.gov
	Office of Emergency Response (OER)	ESF 10 lead and capability contact	Sam Graves, Environmental Administrator, Emergency Coordinating Officer ESF 10	850-245-2875 (O) 850-274-7462 (C) 1-800-320-0519 (Emergency)	Samuel.A.Graves@FloridaDEP.gov
Florida Department of State	Division of Historical Resources: Bureau of Historic Preservation	National Historic Preservation Act compliance	Timothy Parsons, Deputy State Historic Preservation Officer	850-245-6333	Timothy.Parsons@dos.myflorida.com
Florida Department of Transportation	-	ESF 3 lead	Irene Cabral, Emergency Coordination Officer	850-445-7111	Irene.Cabral@dot.state.fl.us

State Agencies Continued

Agency	Division	Topic	Point of Contact	Phone	Email
Florida Division of Emergency	-	Report hazardous material, marine, petroleum or weather incidents	State Watch Office	800-320-0519	-
Management	Danas Danas I	Planning and coordination	Buck Dickinson, State Public Assistance Officer	850-591-4381	Frederick.Dickinson@em.myflorida.com
(FDEM)	Recovery Bureau	Debris considerations	Debris and Special Considerations Program	850-922-5914	-
	Division of Habitat and Species Conservation	Marine debris rapid response coordination and capability contact	Kent Smith, Biological Administrator	850-617-9504	Kent.Smith@MyFWC.com
		Boating and waterways: Derelict Vessel	Phil Horning, Derelict Vessel Program Administrator	850-617-9540	Phil.Horning@MyFWC.com
	Division of Law Enforcement	Program	Captain Travis Franklin, Waterway Management Unit Leader	850-617-9518	Travis.Franklin@MyFWC.com
Florida Fish and Wildlife		Agency marine debris coordination	Jennifer McGee, Marine Debris Program Administrator	850-727-3043	Jennifer.McGee@MyFWC.com
Conservation Commission (FWC)	Division of Marine Fisheries Management	Trap removal programs	Pamela Gruver	850-617-9624	Pamela.Gruver@MyFWC.com
Commission (FWC)	Fish and Wildlife Research Institute (FWRI)	Capability contact for technology, manpower/expertise, electronic equipment	Rene Baumstark, Information Science & Management Section Leader	727 502-4866	Rene.Baumstark@MyFWC.com
		Capability contact for sampling equipment, vessels, logistics	Leanne Flewelling, Deputy Director	727-502-4891	Leanne.Flewelling@MyFWC.com
		Pollution response, resources at risk, damage assessment	Timyn Rice, State Scientific Support Coordinator	727-502-4855 (O) 727-310-7368 (C)	Timyn.Rice@MyFWC.com
	Northwest Florida WMD		-	850-539-5999	-
	South Florida WMD	2	-	561-686-8800	-
Water Management Districts (WMD)	Southwest Florida WMD	Permitting and compliance and response within WMD jurisdiction	-	352-796-7211	-
DISTITICTS (ANIAID)	St. Johns River WMD	response within wivio jurisdiction	-	386-329-4500	-
	Suwannee River WMD		-	386-362-1001	-

Federal Agencies

Agency	Division	Topic	Point of Contact	Phone	Email
Bureau of Safety and Environmental Enforcement (BSEE)	Marine Trash and Debris Program	Planning and coordination	James Sinclair, Marine Ecologist	504-736-2789	James.Sinclair@bsee.gov
	Region IV	Funding following Presidential disaster declaration	Contact local Emergency Management Agency (see FDEM, 2020a)	-	-
Federal Emergency Management Agency (FEMA)		Technical expertise for removal operations and environmental, compliance, and permitting expertise	Scott Fletcher, Sr. Environmental Protection Specialist	202-322-3924 (C)	Scott.Fletcher@fema.dhs.gov
		Environmental and historic preservation	Rose Gutowski, Regional Unified Federal Review (UFR) Coordinator	202-655-8714 (C)	Rose.Gutowski@fema.dhs.gov

Federal Agencies Continued

Agency	Division	Topic	Point of Contact	Phone	Email
		Emergency ESA/EFH consultation	-	-	Nmfs.ser.emergency.consult@noaa.gov
	Notice of March		Atlantic: Pace Wilber	843-568-4184	Pace.Wilber@noaa.gov
	National Marine	EFH information	Gulf: David Dale	727-551-5736	David.Dale@noaa.gov
	Fisheries Service (NMFS or NOAA		Gulf: Rusty Swafford	409-766-3699	Rusty.Swafford@noaa.gov
	Fisheries)		General Contact	727-824-5312	-
	Tistieries)	ESA information	Florida Keys and Caribbean: Melissa Alvarez	201-978-9075 (C)	Melissa. Alvarez@noaa.gov
			Joe Cavanaugh, Consultation Biologist	-	Joseph.Cavanaugh@noaa.gov
National Oceanic	National Ocean Service, Florida Keys	Response in FKNMS and capability contact	Lisa Symons, Regional Response Coordinator	305-434-9370	Lisa.Symons@noaa.gov
and Atmospheric Administration	National Marine Sanctuary (FKNMS)	Compliance consultation	Stephen Werndli, Enforcement Coordinator	305-797-7229 (C)	Stephen.Werndli@noaa.gov
(NOAA)	National Ocean Service, Office of Coast Survey	Navigation preparation and response	Nicolas Alvarado, Regional Navigation Manager - South Florida, Puerto Rico, U.S. Virgin Islands	202-253-9536 (C)	Florida.Navmanager@noaa.gov
	National Ocean	Marine debris planning and coordination	Ashley Hill, Florida Regional Coordinator	240-687-9434 (C)	Ashley.Hill@noaa.gov
	Service, Office of Response and Restoration	Potential to release oil or hazardous	Brad Benggio, Scientific Support Coordinator for USCG District 7 and RRT IV	305-530-7925 (O) 206-375-5697 (24hr)	Brad.Benggio@noaa.gov
		substance	Adam Davis, Scientific Support Coordinator for USCG District 8 and backup for RRT IV	206-549-7759 (C) 206-526-4911 (24hr)	Adam.Davis@noaa.gov
National Park	_	Response on NPS-owned lands	Mark Frey, Chief, Science and Natural Resources Management Division	404-507-5704	Mark_Frey@nps.gov
Service (NPS)	-	nesponse on 144.3-owned lands	C. Anna Toline, Marine Scientist, Oceans Program Coordinator	843-518-1939	Catherine_Toline@nps.gov
Natural Resource Conservation Service (NRCS)	-	Emergency Watershed Protection (EWP) Program Information	Jason Strenth, State Conservation Engineer	352-338-9559 (O) 352-538-4892 (C)	Jason.Strenth@usda.gov
U.S. Air Force	-	Report launch/range debris in a waterway or shoreline	Patrick Command Post	321-494-7001	Cpost2@us.af.mil
	Emergency Operations	Planning and coordination	Jacksonville District (Primary): Logan Wilkinson, Chief Emergency Management	904-232-1881	Logan.C.Wilkinson@usace.army.mil
	Emergency operations	Training and coordination	Mobile District (Support): Matt Tate	251-690-2241	Jacob.M.Tate@sam.usace.army.mil
11.6 A 6 5	Novigation	Federally maintained waterway or	Jacksonville District: Trisston Brown	-	Trisston.Brown@usace.army.mil
U.S. Army Corps of Engineers (USACE)	Navigation	channel	Mobile District: Nate Lovelace	251-694-3713	Nathan.D.Lovelace@usace.army.mil
LIIBIIIEEIS (USACE)			Dale Beter	-	Dale.E.Beter@usace.army.mil
			Shawn Zinszer	-	Shawn.H.Zinszer@usace.army.mil
			Jacksonville District Regulatory Division	904-232-1177	-
continued on next page	Regulatory Program	Compliance and permitting expertise	North Branch (Pensacola, Panama City, Jacksonville, Cocoa): Andy Kizlauskas, Chief	850-763-0717 x 8 904-304-9095 (C)	Andrew.A.Kizlauskas@usace.army.mil
			South Branch (Palm Beach Gardens, Miami): Susan Kaynor	904-232-2517	Susan.R.Kaynor@usace.army.mil

Federal Agencies Continued

Agency	Division	Topic	Point of Contact	Phone	Email
continued from previous	Regulatory Program	Compliance and permitting expertise	West Branch (Gainesville, Tampa, Ft. Myers): Kelly Unger, Chief	904-232-1676	Kelly.E.Unger@usace.army.mil
page		Capability contact for remote sensing (UAS)	Brian Brodehl	904-232-3600	-
U.S. Army Corps of		Capability contact for UAV/UAS	Mike Hensch	904-232-2665	-
Engineers (USACE)	-	Capability contact for environmental cleanup expertise	Bill Niemes	904-232-2815	-
		Capability contact for equipment	Mark Shore	863-983-8101x236	-
		Capability contact for NEPA	Eric Summa	904-232-1665	1
	-	Potential to release oil or hazardous substance	National Response Center (NRC)	800-424-8802	1
			LTJG Andrew Garcia, RRT IV Coordinator	305-415-7072	Andrew.M.Garcia@uscg.mil
		Planning and coordination	Forest Willis, RRT IV Co-Chair	305-415-6676	Forest.A.Willis@uscg.mil
	District 7		Richard Lavigne, DRAT Supervisor	305-415-7138	Richard.J.Lavigne@uscg.mil
	District /	Sector Key West capability contact	Sector Key West Command Center	305-292-8727	-
U.S. Coast Guard (USCG)		Sector Miami capability contact	Sector Miami Command Center	305-535-4472 305-535-4520	-
	District 8		Dee Oos, Area Contingency Plan Program Manager	504-671-2233	Damara.A.Oos@uscg.mil
		Planning and coordination	Mike Sams, Incident Management Preparedness Advisor	504-671-2234	Michael.K.Sams@uscg.mil
			Adam Tyndale, Response Equipment Coordinator	504-671-2063	Adam.J.Tyndale@uscg.mil
			District Response Advisory Team (DRAT) Supervisor	504-589-6225	•
		Sector Mobile capability contact	Sector Mobile: USCG Sector Mobile Command Center	251-441-6211	-
		Potential to release oil or hazardous substance	National Response Center (NRC)	800-424-8802	-
U.S. Environmental	Dogion IV		Gary Andrew, RRT IV and ESF 10 Coordinator	678-733-1621	Andrew.Gary@epa.gov
Protection Agency (EPA)	Region IV	Planning and coordination	Jose Negron, On-Scene Coordinator	404-562-8754	-
			Chris Russell, On-Scene Coordinator	850-274-1575	Russell.Chris@epa.gov
		Capability contact	EPA Region IV Duty Officer	404-562-8700	-
			Larry Williams, State Supervisor	772-469-4251	Larry_Williams@fws.gov
			Gian Basili, Deputy State Supervisor	904-731-3079	Gianfranco_Basili@fws.gov
	Ecological Service	Compliance and permitting expertise	Karen Frutchey, Southeast Sea Turtle Coordinator	808-237-9032 (C)	Karen_Frutchey@fws.gov
U.S. Fish and Wildlife	Program	compliance and permitting expertise	North Florida Ecological Services Field Office	904-731-3336	FW4FLESRegs@fws.gov
Service (USFWS)			Panama City Ecological Services Field Office	850-769-0552	FW4FLESRegs@fws.gov
			South Florida Ecological Services Field Office	772-562-3909	FW4FLESRegs@fws.gov
	National Wildlife Refuges	Response in Florida Keys NWR Complex	Steve Berger, Senior Federal Wildlife Officer	-	Steven_Berger@fws.gov

Tribal Governments

Agency	Division	Topic	Point of Contact	Phone	Email
	-	Response on tribal lands	Billy Cypress, Chairman	305-223-8380	-
Miccosukee Tribe of Indians			Marla Poole	305-223-8380	Marlap@miccosukeetribe.com
			Beverly Tiger	305-223-8380	Beverlyt@miccosukeetribe.com
Seminole Tribe of Florida	-	Response on tribal lands	Marcellus Osceola Jr., Chairman	954-966-6300	Chairman@semtribe.com





Gina M. Raimondo United States Secretary of Commerce

Dr. Richard W. Spinrad
Under Secretary of Commerce for Oceans and Atmosphere
and NOAA Administrator

Nicole R. LeBoeuf Assistant Administrator for Ocean Services and Coastal Zone Management